Application ID: AVHVW5-20231101-01

Refugio Groundwater Conservation District P.O. Box 116, Refugio, Texas 78377 www.rgcd.org



Page 1 of 2

APPLICATION TO REQUEST THE PROTECTION OF HISTORIC USE OF A GRANDFATHERED WELL SYSTEM

	e and address of the applicant: nerce Refugio, Texas 78377	
Jose Deleon, 613 Comi	nerce Relugio, Texas 76577	
Item 2: Specify the nan	ne and address of the person that owns the su	bject well system
Town of Refugio, 613 C	Commerce Refugio, Texas 78377	
Item 3: Specify the geog	graphic coordinate of each of the subject wells	
Latitude:	N, Longitude:	W
Latitude:	N, Longitude:	
Item 4: Specify the histo	oric use validation year:	

Application to Request Protection of Historic Use of a Well System

Revision: 20230223

Refugio Groundwater Conservation District P.O. Box 116, Refugio, Texas 78377 www.rgcd.org

Item 6: Specify the purpose of use of the groundwater resources produced by the subject well system during the historic use validation year:

Public Water System

Item 7: Describe the evidence of historic use supplied with the application to be used by the district to validate the historic use of the subject well system:

Texas Water Development Board - Water Use Survey 2002

Item 8: Required Statements and Signature of the Applicant

I confirm the subject well system was used in a manner that qualifies as non-exempt use during the historic use validation period;

I certify, under penalty of law, that the well system owner possesses the legal authority to produce groundwater resources from the subject well system; and

I certify, under penalty of law, that the information reported on and attached to the application was prepared under the direction or supervision of the applicant and is, to the best of the knowledge and belief of the applicant, true, accurate and complete; and

I certify, under penalty of law, that the subject well system shall be operated in accordance with the rules of the district and regulations of the State of Texas.

Signature of Applicant Date of Signature

Note 1: The district may request additional information not requested in this application in order to evaluate the request relative to the rules of the district.

Note 2: The applicant is required to submit an affidavit confirming that the evidence of historic use submitted to support the validation of the historic use of the water wells of the subject well system is to the best of the knowledge and belief of the person providing the evidence of historic use true and correct and that all available information concerning groundwater production of the subject well system during the historic use validation year has been provided to the district.

Application to Request Protection of Historic Use of a Well System Revision: 20230223

Page 2 of 2

Refugio Groundwater Conservation District P.O. Box 116, Refugio, Texas 78377 www.rgcd.org

AFFIDAVIT REGARDING EVIDENCE OF HISTORIC USE OF A WELL SYSTEM

, Jose Deleon	who having been duly sworn state the					
following:	-					
"I am 18 years of age or older and competent to	submit this affidavit."					
"The evidence of historic use submitted to suppowell system with wells located at:	rt the validation of the historic use of the					
Latitude: N, Longi	tude:W					
is to the best of my knowledge and belief true and correct and that all available information concerning groundwater production of the subject well during the historic use validation year has been provided to the district with this application."						
Signature of Affiant						
Notary Public's Certificate Subscribed and sworn to before me, by the said this	Jose Deleon					
	$\frac{2}{2}$, to certify which withess my hand					
Notary Public Signature	CALLIE SHRECKENGOST My Notary ID # 6083640 Expires November 25, 2024					
Notary Public Printed Name						
Notary Public in and for Refugio	County, Texas. My commission					
expires 11-25, 2024.						
Affidavit regarding Evidence of Historic Use Revision: 20221110	Page 1 of 1					

Date/Time Survey Submitted: 6/15/2010 4:26:19 PM

TEXAS WATER DEVELOPMENT BOARD WATER USE SURVEY

WATER USE IN CALENDAR YEAR: 2002

NYSTEM NAME:

CITY OF REFUGIO

SURVEY NUMBER:

0722600

PERATOR NAME:

PRIMARY USED COUNTY:

REFUGIO

AULTIPLE SURVEY ORG:

PO BOX 1020

PRIMARY USED RIVER BASIN: ORGANIZATION MAIN PHONE:

SAN ANTONIO-NUECES

EAILING ADDRESS 1: LAILING ADDRESS 2:

CITY OF REFUGIO

• •

ATYISTATEZEP:

REFUGIO

TX 78377-

WEB:

MAIN EMAIL:

PWS CODE:

1980001

NTAKE:

WS NAME:

Water	Type	County	Bastn	Aquifer			Motered or Estimated	Breckish / Seline (Y or N)	% Treated Prior to Intelie	Total Volum	o (galions)
GROUND W SUPI	ATER SELF PLIED	REFUGIO	SAN ANTONIO- NUECES	GULF COAST AQUIFER			M	N	0.00		188,602,000
JANUARY	FEBRUARY	MARCH	APREL.	MAY	JUNE	JULY	AUGUST	SEPTEMBER	OCTOBER	NOVEMBER	DECEMBER
13,534,000	12,334,000	15,851,000	18,550,000	21,826,000	21,785,000	14,645,000	17,442,000	12,931,000	12,168,000	12,641,000	12,695,000

CONNECTIONS & JSAGE:	CONNECTIONS	VOLUME (GALLONS)
OTAL METERED RETAIL:	1,344	0
. Residential - Single Femily	0	0
Residential - Multi Family	•	0
Institutional.	•	0
Commercial	0	
Industrial	. 0	0
Agiriculturie	0	0
Rausa	0	0
TOTAL UNKETERED:	0	0

WATER SYSTEM INFORMATION:

Estimated full-time residential population served directly by this system 2.900

The Refugio Groundwater Conservation District requires certain information to be supplied with production permit applications including information regarding the boundary and size of the related tracts of land ownership and groundwater ownership. This form may be used to confirm details regarding the spatial aspects of a permitting request by the applicant.

The map below illustrates the boundary of the subject tracts of contiguous ownership of groundwater resources (dashed line symbol) associated with permitting request RGCD - AVHUWS - Town of Refugio as understood by the district. In addition, the map illustrates the location of any water wells registered with the district within the boundary (cross symbol).

The calculated area of the subject tracts of contiguous ownership of groundwater resources is 3.04 acres.


By my signature, I confirm that the boundary of the subject tracts of contiguous ownership of groundwater resources, the calculated acreage for the boundary, and the location of existing wells within in the boundary are accurrately represented on this form.

Signature of the Applicant

Jose Delen

Printed Name

10/16/23



The Refugio Groundwater Conservation District requires certain information to be supplied with production permit applications including information regarding the boundary and size of the related tracts of land ownership and groundwater ownership. This form may be used to confirm details regarding the spatial aspects of a permitting request by the applicant.

The map below illustrates the boundary of the subject tracts of contiguous ownership of land (dashed line symbol) associated with permitting request RGCD - AVHUWS - Town of Refugio as understood by the district. In addition, the map illustrates the location of any water wells registered with the district within the boundary (cross symbol).


The calculated area of the subject tracts of contiguous ownership of land is 3.04 acres.

By my signature, I confirm that the boundary of the subject tracts of contiguous ownership of land, the calculated acreage for the boundary, and the location of existing wells within in the boundary are accurrately represented on this form.

Signature of the Applicant

70/16/23 Date

Printed Name



The Refugio Groundwater Conservation District requires certain information to be supplied with production permit applications including information regarding the boundary and size of the related tracts of land ownership and groundwater ownership. This form may be used to confirm details regarding the spatial aspects of a permitting request by the applicant.

The map below illustrates the boundary of the subject tracts of contiguous ownership of land (dashed line symbol) associated with permitting request RGCD - AVHUWS - Town of Refugio - 02 as understood by the district. In addition, the map illustrates the location of any water wells registered with the district within the boundary (cross symbol).

The calculated area of the subject tracts of contiguous ownership of land is 4.27 acres.


By my signature, I confirm that the boundary of the subject tracts of contiguous ownership of land, the calculated acreage for the boundary, and the location of existing wells within in the boundary are accurrately represented on this form.

Signature of the Applicant

10/16/23

Date

Printed Name



The Refugio Groundwater Conservation District requires certain information to be supplied with production permit applications including information regarding the boundary and size of the related tracts of land ownership and groundwater ownership. This form may be used to confirm details regarding the spatial aspects of a permitting request by the applicant.


The map below illustrates the boundary of the subject tracts of contiguous ownership of groundwater resources (dashed line symbol) associated with permitting request RGCD - AVHUWS - Town of Refugio - 02 as understood by the district. In addition, the map illustrates the location of any water wells registered with the district within the boundary (cross symbol).

The calculated area of the subject tracts of contiguous ownership of groundwater resources is 4.27 acres.

By my signature, I confirm that the boundary of the subject tracts of contiguous ownership of groundwater resources, the calculated acreage for the boundary, and the location of existing wells within in the boundary are accurrately represented on this form.

Signature of the Applicant

10/16/23



HISTORIC-USE PRODUCTION PERMIT FOR A WELL SYSTEM

This permit is granted in accordance with the provisions of the rules of the Refugio Groundwater Conservation District and is granted on the basis of and contingent upon the accuracy of the information supplied in the associated application.

Acceptance of a permit by the applicant, the authorized agent, the authorized operator, or the owner of groundwater resources constitutes acknowledgement and acceptance of the conditions, limitations, and restrictions of the permit and the rules of the district.

Permit ID:	HUPPWS-20231204-02
Permit Issuance Date:	December 4, 2023
Application ID:	AVHUWS-20231101-01
Permitting Request Case ID:	PRC-20231113-01
Applicant and Address:	Jose Deleon, 613 Commerce Street,
	Refugio, Texas 78377
Owner of Groundwater Resources	The Town of Refugio, 613 Commerce
and Address:	Street, Refugio, Texas 78377
Authorized Operator and Address:	Jose Deleon, 613 Commerce Street,
	Refugio, Texas 78377

Well ID and Coordinates:	GW-00194, 28.298617 -97.271949
Well ID and Coordinates:	GW-00272, 28.30837 -97.2772
Authorized Purpose of Use of the	Bublic Water System
Subject Well:	Public Water System
Authorized Groundwater Production	4 200 gallana nag minuta
Amount per Minute:	1,200 gallons per minute
Authorized Groundwater Production	E72 CC core foot
Amount per Year:	572.66 acre-feet

GENERAL POLICIES RELATED TO PERMITS

Per Rule 4.1(1) of the rules of the district, the district grants this permit with conditions, restrictions, limitations, and requirements determined to be necessary by the district to conserve, preserve and protect the groundwater resources within the boundary of the district.

Per Rule 4.1(2) of the rules of the district, the district grants this permit in accordance with and subject to the rules of the district, the management plan of the district, orders of the board of directors, and the laws of the State of Texas.

Per Rule 4.1(3) of the rules of the district, the district grants this permit with conditions, restrictions, limitations, and requirements determined to be necessary by the district to achieve the desired future conditions of the district as established under Chapter 36 of the Texas Water Code and documented in the Management Plan of the district.

Per Rule 4.1(4), the district may modify or amend the restrictions, conditions, and requirements of a permit pursuant to the provisions of the rules of the district.

Per Rule 4.1(5), the board of directors may order the immediately suspension of activities authorized by a permit or district waiver issued by the district if the board of directors finds that false information has been supplied regarding the permit or related district waiver by the applicant, the authorized agent, the authorized operator, or owner of groundwater resources.

Per Rule 4.1(6), the board of directors may revoke a permit or district waiver if it finds that false information has been supplied regarding the permit or district waiver by the applicant, the authorized agent, the authorized operator, or owner of groundwater resources.

Per Rule 4.1(7), the district expressly prohibits the activities authorized by a permit upon termination, expiration, violation, or revocation of the permit or district waiver by the board of directors.

Per Rule 4.1(27), the district may suspend, revoke, or terminate a permit for violations of the terms, conditions, requirements, or special provisions of a permit or related district waiver.

REPORTING REQUIREMENT RELATED TO NON-EXEMPT-USE WELLS

Per Rule 4.2(1) of the rules of the district, the authorized operator of a permit shall report to the district any monitoring data required under the permit within thirty days (30 days) of the close of the relevant reporting period unless specified otherwise within the rules of the district or the permit.

GENERAL PROCEDURES RELATED TO PERMITTING

Per Rule 4.3(6) of the rules of the district, the application associated with this permit is incorporated into the permit.

GENERAL PROCEDURES RELATED TO RENEWAL AND AMENDMENT OF PERMITS

Per Rule 4.4(7) of the rules of the district, the well owner, well field owner, or well system owner of a non-exempt-use well, a nonexempt-use well field, or a non-exempt-use well system shall submit to the district an application to amend any registrations or permits within ninety days (90 days) of acquiring the non-exempt-use well, the non-exempt-use well field, or the non-exempt-use well system.

GENERAL POLICIES RELATED TO PROTECTION OF HISTORIC USE PERMITTING

Per Rule 5.1(3) of the rules of the district, the amount of groundwater validated as historic use is limited to the volume of produced groundwater by the subject grandfathered non-exempt-use well system validated for a particular purpose of use in a particular calendar year in the historic use validation period.

On December 4, 2023, the Board of Direc production permit.	ctors adopted a motion to approve this
Tim Andruss, General Manager	Date
Permit Acceptance:	
	nowledgement of and agreement to comply s, limitations, and restrictions within this permit
Authorized Operator or Agent	Date
NOTARY PUBI	LIC'S CERTIFICATE
Subscribed and sworn to before me, by th	ne said,
this day of	_, 20, to certify which witness my hand an
Notary Public Signature	
Notary Public Printed Name	
Notary Public in and for	County, Texas.
My commission expires	
HUPPWS-20231204-02	Page 3 of 3

Application ID: AV HUWS - 2023 1001-02

Refugio Groundwater Conservation District P.O. Box 116, Refugio, Texas 78377 www.rgcd.org

APPLICATION TO REQUEST THE PROTECTION OF HISTORIC USE OF A GRANDFATHERED **WELL SYSTEM**

Item 1: Specify the name and	address of the applicant:		
Andrew Biery, City of Austw	rell, P.O. Box 147, Austwell, Te	exas 77950	
Item 2: Specify the name and	d address of the person tha	t owns the subject v	vell system
City of Austwell, P.O. Bo	ox 147, Austwell, Texas 77950		
Item 3: Specify the geograph	ic coordinate of each of the	subject wells:	,
Item 3: Specify the geograph		-	V
Latitude: 28.38603	N, Longitude:	-96.842392	v
	N, Longitude:N, Longitude:	-96.842392 -96.843055	v
Latitude: 28.38603 28.391205 Latitude:	N, Longitude: N, Longitude: N, Longitude:	-96.842392 -96.843055	v

Item 5: Specify the volume of groundwater, in acre-feet, produced by the subject well system during the historic use validation year (note: 1 acre-foot = 325,851 gallons):

Refugio Groundwater Conservation District P.O. Box 116, Refugio, Texas 78377 www.rgcd.org

Item 6: Specify the purpose of use of the groundwater resources produced by the subject well system during the historic use validation year:

Public Water Supply

Item 7: Describe the evidence of historic use supplied with the application to be used by the district to validate the historic use of the subject well system:

TWDB - Water Use Survey CY2003

Item 8: Required Statements and Signature of the Applicant

I confirm the subject well system was used in a manner that qualifies as non-exempt use during the historic use validation period;

I certify, under penalty of law, that the well system owner possesses the legal authority to produce groundwater resources from the subject well system; and

I certify, under penalty of law, that the information reported on and attached to the application was prepared under the direction or supervision of the applicant and is, to the best of the knowledge and belief of the applicant, true, accurate and complete; and

I certify, under penalty of law, that the subject well system shall be operated in accordance with the rules of the district and regulations of the State of Texas.

Signature of Applicant

9-13-2023

Date of Signature

Note 1: The district may request additional information not requested in this application in order to evaluate the request relative to the rules of the district.

Note 2: The applicant is required to submit an affidavit confirming that the evidence of historic use submitted to support the validation of the historic use of the water wells of the subject well system is to the best of the knowledge and belief of the person providing the evidence of historic use true and correct and that all available information concerning groundwater production of the subject well system during the historic use validation year has been provided to the district.

Refugio Groundwater Conservation District P.O. Box 116, Refugio, Texas 78377 www.rgcd.org

AFFIDAVIT REGARDING EVIDENCE OF HISTORIC USE OF A WELL SYSTEM

HISTORIC USE OF A WELL SYSTEM	
I, Hora Biary , who having been duly sworn following:	state the
"I am 18 years of age or older and competent to submit this affidavit."	
"The evidence of historic use submitted to support the validation of the historic well system with wells located at:	use of the
Latitude: <u>48.38603</u> , <u>26.391205</u> N, Longitude: <u>96.842392</u> , <u>96.843</u>	055 W
is to the best of my knowledge and belief true and correct and that all available in concerning groundwater production of the subject well during the historic use year has been provided to the district with this application."	
Signature of Affiant	
Notary Public's Certificate	
Notary Public's Certificate Subscribed and sworn to before me, by the said Andrew Biery	
	my hand
Subscribed and sworn to before me, by the said Andrew Biery	, my hand
Subscribed and sworn to before me, by the said Andrew Biery this 19th day of September, 2023, to certify which witness	my hand
Subscribed and sworn to before me, by the said Andrew Biery this 19th day of September, 2023, to certify which witness and seal of office. Bonnie Mutschler Notary Public Signature Bonnie Mutschler Notary Public Printed Name Bonnie Mutschler Notary Public Printed Name	my hand
Subscribed and sworn to before me, by the said Andrew Biery this 19th day of September, 2023, to certify which witness and seal of office. Bonnie Mutschler Notary Public Signature Bonnie Mutschler Notary Public Signature Bonnie Mutschler Notary Public State of Texas ID# 133971166 COMM. EXP. 08-29-2026	

by Submitted: 6/15/2010 4:26:19 PM

TEXAS WATER DEVELOPMENT BOARD WATER USE SURVEY

WATER USE IN CALENDAR YEAR: 2003

AME:

CITY OF AUSTWELL

CITY OF AUSTWELL

SURVEY NUMBER:

6041400

R NAME:

/ Malmer

PRIMARY USED COUNTY: REFUGIO

SURVEY ORG:

PRIMARY USED RIVER BASIN: ORGANIZATION MAIN PHONE: SAN ANTONIO-NUECES

DDRESS 1:

PO BOX 147

MAIN EMAIL:

DDRESS 2:

EZIP:

Ŀ

AUSTWELL

TX

77950-0147

WEB:

PWS CODE:

1960006

Water	Тура	County	Basin	Aquifer			Metered or Estimated	Brackish / Sailne (Y or N)	% Treated Prior to Intales	Total Volum	
ND W	ATER SELF	REFUGIO	SAN ANTONIO- NUECES	GULF COAST AQUIFER			M	N	0,00		6,750,500
ïY	FEBRUARY	MARCH	APRIL	MAY	JUNE	JULY	AUGUST	SEPTEMBER	OCTOBER	NOVEMBER	DECEMBER
1,600	505,800	561,700	709,600	840.500	776,600	518,900	710.200	376,900	325,700	505,500	576,100

TIONS &	CONNECTIONS	Volume (Ballons)
TERED RETAIL:	127	0
iai - Single Family	0	0
ial - Multi Family	0	0
nel	0	0
ciel .	a	0
1	O	0
16	0	O
	a	0
METERED:	0	0

SYSTEM INFORMATION:

uil-time residential population served directly by this system 380

The Refugio Groundwater Conservation District requires certain information to be supplied with production permit applications including information regarding the boundary and size of the related tracts of land ownership and groundwater ownership. This form may be used to confirm details regarding the spatial aspects of a permitting request by the applicant.

The map below illustrates the boundary of the subject tracts of contiguous ownership of groundwater resources (dashed line symbol) associated with permitting request AVHUWS - 20230912-02 as understood by the district. In addition, the map illustrates the location of any water wells registered with the district within the boundary (cross symbol).

The calculated area of the subject tracts of contiguous ownership of groundwater resources is 0.21 acres.

By my signature, I confirm that the boundary of the subject tracts of contiguous ownership of groundwater resources, the calculated acreage for the boundary, and the location of existing wells within in the boundary are accurrately represented on this form.

Signature of the Applicant

MAYOR

Printed Name

Printed Date: September 12, 2023

9-13-2023 Date



The Refugio Groundwater Conservation District requires certain information to be supplied with production permit applications including information regarding the boundary and size of the related tracts of land ownership and groundwater ownership. This form may be used to confirm details regarding the spatial aspects of a permitting request by the applicant.

The map below illustrates the boundary of the subject tracts of contiguous ownership of land (dashed line symbol) associated with permitting request AVHUWS - 20230912-02 as understood by the district. In addition, the map illustrates the location of any water wells registered with the district within the boundary (cross symbol).

The calculated area of the subject tracts of contiguous ownership of land is 0.21 acres.

By my signature, I confirm that the boundary of the subject tracts of contiguous ownership of land, the calculated acreage for the boundary, and the location of existing wells within in the boundary are accurrately represented on this form.

Signature of the Applicant

JAPRIN BINRY

Printed Name

9-13-2023 Date

Date

Printed Date: September 12, 2023



The Refugio Groundwater Conservation District requires certain information to be supplied with production permit applications including information regarding the boundary and size of the related tracts of land ownership and groundwater ownership. This form may be used to confirm details regarding the spatial aspects of a permitting request by the applicant.

The map below illustrates the boundary of the subject tracts of contiguous ownership of groundwater resources (dashed line symbol) associated with permitting request AVHUWS - 20230912-01 as understood by the district. In addition, the map illustrates the location of any water wells registered with the district within the boundary (cross symbol).

The calculated area of the subject tracts of contiguous ownership of groundwater resources is 12.84 acres.

By my signature, I confirm that the boundary of the subject tracts of contiguous ownership of groundwater resources, the calculated acreage for the boundary, and the location of existing wells within in the boundary are accurrately represented on this form.

Signature of the Applicant

9-13-2003 Date

Printed Date: September 12, 2023



The Refugio Groundwater Conservation District requires certain information to be supplied with production permit applications including information regarding the boundary and size of the related tracts of land ownership and groundwater ownership. This form may be used to confirm details regarding the spatial aspects of a permitting request by the applicant.

The map below illustrates the boundary of the subject tracts of contiguous ownership of land (dashed line symbol) associated with permitting request AVHUWS - 20230912-01 as understood by the district. In addition, the map illustrates the location of any water wells registered with the district within the boundary (cross symbol).

The calculated area of the subject tracts of contiguous ownership of land is 12.84 acres.

By my signature, I confirm that the boundary of the subject tracts of contiguous ownership of land, the calculated acreage for the boundary, and the location of existing wells within in the boundary are accurrately represented on this form.

Signature of the Applicant

9-13-2023 Date

Printed Date: September 12, 2023



RGCD - Meeting Packet for December 4, 2023 - Supplemental Documentation | Page 19 of 22

HISTORIC-USE PRODUCTION PERMIT FOR A WELL SYSTEM

This permit is granted in accordance with the provisions of the rules of the Refugio Groundwater Conservation District and is granted on the basis of and contingent upon the accuracy of the information supplied in the associated application.

Acceptance of a permit by the applicant, the authorized agent, the authorized operator, or the owner of groundwater resources constitutes acknowledgement and acceptance of the conditions, limitations, and restrictions of the permit and the rules of the district.

Permit ID:	HUPPWS-20231204-01
Permit Issuance Date:	December 4, 2023
Application ID:	AVHUWS-20231101-02
Permitting Request Case ID:	PRC-20231108-01
Applicant and Address:	Andrew Biery, P.O. Box 147, Austwell,
	Texas 77950
Owner of Groundwater Resources	The City of Austwell, P.O. Box 147,
and Address:	Austwell, Texas 77950
Authorized Operator and Address:	Andrew Biery, P.O. Box 147, Austwell,
	Texas 77950

Well ID and Coordinates:	GW-00173, 28.38603 -96.842392
Well ID and Coordinates:	GW-00359, 28.391205 -96.843055
Authorized Purpose of Use of the	Bublic Water System Hose
Subject Well:	Public Water System Uses
Authorized Groundwater Production	290 gallons per minute
Amount per Minute:	
Authorized Groundwater Production	20.74 save foot per year
Amount per Year:	20.71 acre-feet per year

GENERAL POLICIES RELATED TO PERMITS

Per Rule 4.1(1) of the rules of the district, the district grants this permit with conditions, restrictions, limitations, and requirements determined to be necessary by the district to conserve, preserve and protect the groundwater resources within the boundary of the district.

Per Rule 4.1(2) of the rules of the district, the district grants this permit in accordance with and subject to the rules of the district, the management plan of the district, orders of the board of directors, and the laws of the State of Texas.

Per Rule 4.1(3) of the rules of the district, the district grants this permit with conditions, restrictions, limitations, and requirements determined to be necessary by the district to achieve the desired future conditions of the district as established under Chapter 36 of the Texas Water Code and documented in the Management Plan of the district.

Per Rule 4.1(4), the district may modify or amend the restrictions, conditions, and requirements of a permit pursuant to the provisions of the rules of the district.

Per Rule 4.1(5), the board of directors may order the immediately suspension of activities authorized by a permit or district waiver issued by the district if the board of directors finds that false information has been supplied regarding the permit or related district waiver by the applicant, the authorized agent, the authorized operator, or owner of groundwater resources.

Per Rule 4.1(6), the board of directors may revoke a permit or district waiver if it finds that false information has been supplied regarding the permit or district waiver by the applicant, the authorized agent, the authorized operator, or owner of groundwater resources.

Per Rule 4.1(7), the district expressly prohibits the activities authorized by a permit upon termination, expiration, violation, or revocation of the permit or district waiver by the board of directors.

Per Rule 4.1(27), the district may suspend, revoke, or terminate a permit for violations of the terms, conditions, requirements, or special provisions of a permit or related district waiver.

REPORTING REQUIREMENT RELATED TO NON-EXEMPT-USE WELLS

Per Rule 4.2(1) of the rules of the district, the authorized operator of a permit shall report to the district any monitoring data required under the permit within thirty days (30 days) of the close of the relevant reporting period unless specified otherwise within the rules of the district or the permit.

GENERAL PROCEDURES RELATED TO PERMITTING

Per Rule 4.3(6) of the rules of the district, the application associated with this permit is incorporated into the permit.

GENERAL PROCEDURES RELATED TO RENEWAL AND AMENDMENT OF PERMITS

Per Rule 4.4(7) of the rules of the district, the well owner, well field owner, or well system owner of a non-exempt-use well, a nonexempt-use well field, or a non-exempt-use well system shall submit to the district an application to amend any registrations or permits within ninety days (90 days) of acquiring the non-exempt-use well, the non-exempt-use well field, or the non-exempt-use well system.

GENERAL POLICIES RELATED TO PROTECTION OF HISTORIC USE PERMITTING

Per Rule 5.1(3) of the rules of the district, the amount of groundwater validated as historic use is limited to the volume of produced groundwater by the subject grandfathered non-exempt-use well system validated for a particular purpose of use in a particular calendar year in the historic use validation period.

On December 4, 2023, the Board of Direct production permit.	ors adopted a motion to approve this
Tim Andruss, General Manager	Date
Permit Acceptance:	
	owledgement of and agreement to comply , limitations, and restrictions within this permit
Authorized Operator or Agent	Date
NOTABY BURL	IC'S CERTIFICATE
Subscribed and sworn to before me, by the	
	_, 20, to certify which witness my hand and
Notary Public Signature	
Notary Public Printed Name	
Notary Public in and for	County, Texas.
My commission expires	
HUPPWS-20231204-01	Page 3 of 3